

# TYPE OF LOCALITY 5 (loc5)






File: Y09D2B-farm inputs-transport

## Overview

---

Type: Continuous Valid cases: 450 (466.6)  
Format: numeric Invalid: 0 (0)  
Width: 8 Minimum: 1  
Decimals: 0 Maximum: 5  
Range: 1-5

### CATEGORIES

Value	Category	Cases	Weighted	
1	Accra	5	5	 1.1%
2	Other Urban	89	93	 19.9%
3	Rural Coastal	138	143	 30.6%
4	Rural Forest	161	168	 36.0%
5	Rural Savannah	57	58	 12.5%

Warning: these figures indicate the number of cases found in the data file. They cannot be interpreted as summary statistics of the population of interest.